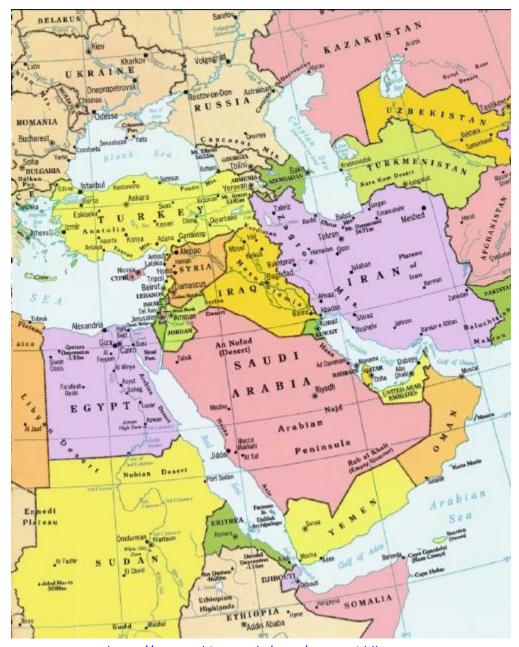
Middle-East Chaos with Graphs

L. David Roper, http://www.roperld.com/personal/RoperLDavid.htm
18 November 2015

Introduction

I have been confused about the chaos that exists in the Middle-East countries. This is an attempt to try to understand it using maps and data.

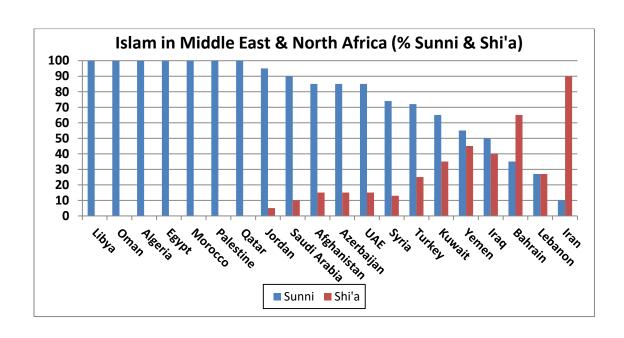


https://cmes.uchicago.edu/page/maps-middle-east



https://deepresource.wordpress.com/category/countries/iran/

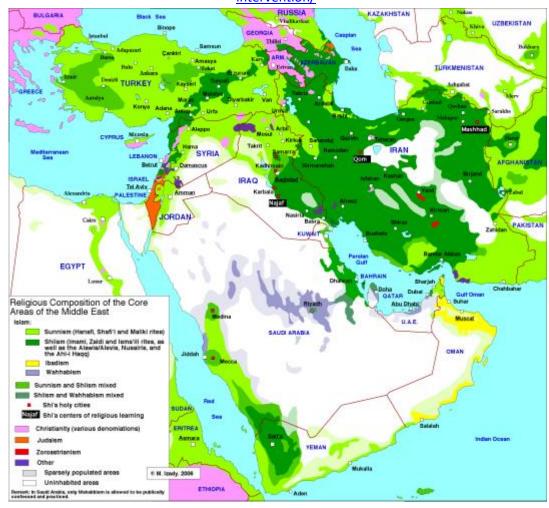
Islam



Lines in the Sand: Shiites as % of Muslim Population



 $\frac{http://blogs.timesofisrael.com/sunni-shia-geopolitics-maintaining-the-balance-of-power-in-the-levant-through-intervention/$



https://deepresource.wordpress.com/category/countries/iran/

References

- https://en.wikipedia.org/wiki/Islam in Armenia (0.1%)
- https://en.wikipedia.org/wiki/Islam in China (2%)
- https://en.wikipedia.org/wiki/Islam in Georgia (country) (10%)
- https://en.wikipedia.org/wiki/Islam in Pakistan (96%)
- https://en.wikipedia.org/wiki/Indonesia (87% of which 99% Sunni)
- https://en.wikipedia.org/wiki/Islam_in_India (14%)

North Africa and Middle East



http://www.chinatourmap.com/world-maps/africa/north-africa-map.html

Kurdistan

https://en.wikipedia.org/wiki/Kurdistan

A "country" without international borders:



http://anthropaulicy.blogspot.com/2015/01/kurdish-female-fighters-symbols-of.html

http://www.everyculture.com/wc/Tajikistan-to-Zimbabwe/Kurds.html

"The Kurds at first resisted the **Islamic** invasion during the seventh century AD. They gave in after the **Islamic** victory near the modern-day Iraqi city of Sulaimaniya in AD 643. Most Kurds are now **Sunni Muslims** (a branch of **Islam**). About one-fifth are **Shi'ite Muslims**, most of whom live in Iran."

References

- https://en.wikipedia.org/wiki/History of the Kurds
- https://en.wikipedia.org/wiki/Iranian Kurdistan
- https://en.wikipedia.org/wiki/Iraqi Kurdistan
- https://en.wikipedia.org/wiki/Turkish Kurdistan
- https://en.wikipedia.org/wiki/Iranian Kurdistan
- Syrian Kurdistan (Rojava)

Syria History

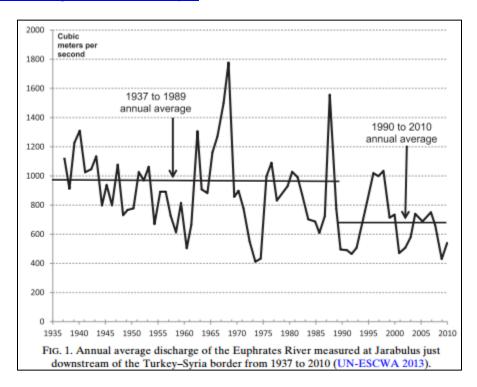
- 1. Established as a French-Mandate state after World War I.
- 2. Independence from France in 1945 as a founding member of the United Nations.
- 3. Many military coups 1949-1971.
- 4. Union with Egypt 1958-1961.
- 5. Constitutional reform in 1961.
- 6. Ba'athist coup in 1963.
- 7. Emergency Law from 1963-2011.
- 8. Hafez al-Assad president 1970-2000.
- 9. Bashar al-Assad president 2000-?.

Syria Tribal Regions



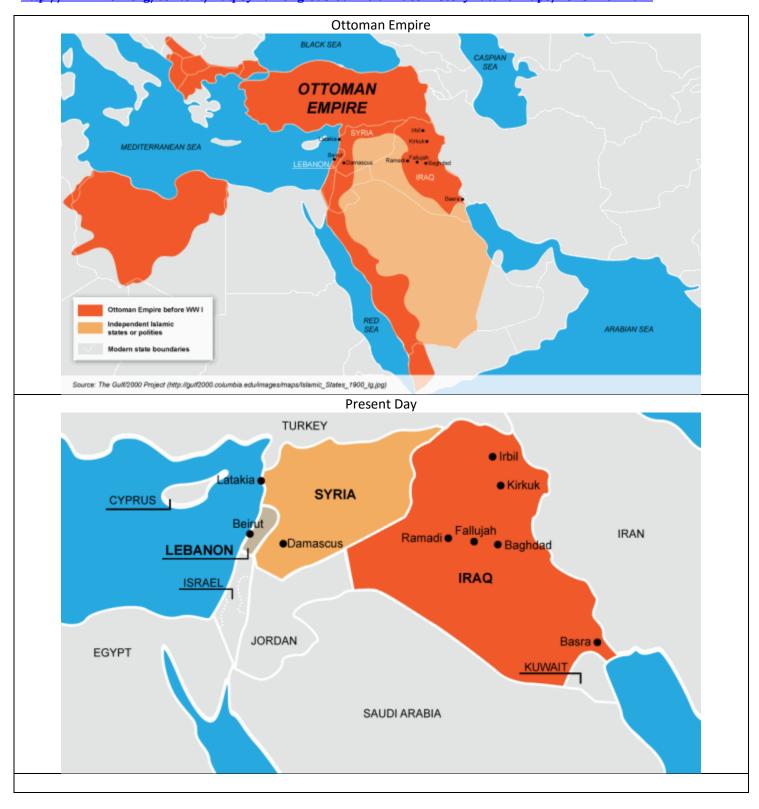
http://www.valuewalk.com/2013/01/syria-and-irag-a-five-state-solution/

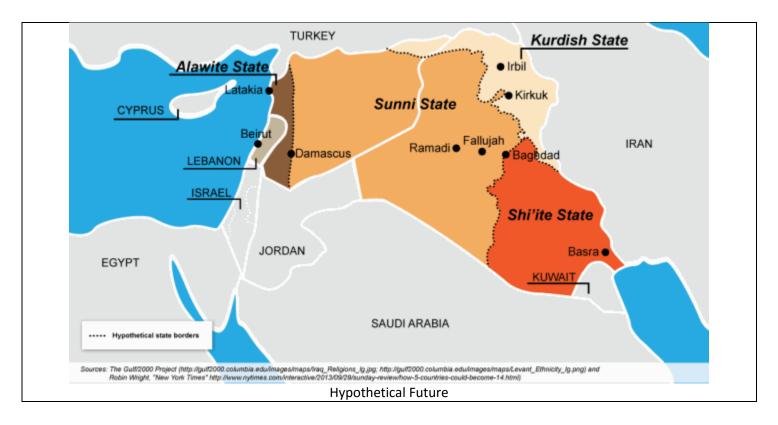
Syria DroughtWater, Drought, Climate Change, and Conflict in Syria



Iraq And Syria: Past, Present, And (Hypothetical) Future Maps

http://www.rferl.org/content/iraq-syria-religious-ethnic-divides-history-future-maps/25232404.html







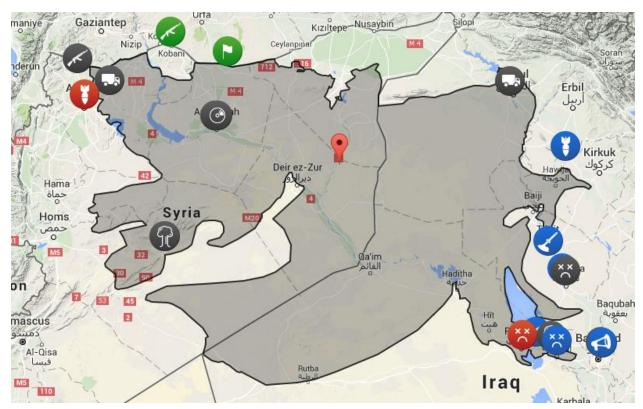
http://www.globalresearch.ca/the-new-thirty-years-war-in-the-middle-east-a-western-policy-of-chaos/5469351

http://isis.liveuamap.com/ Urfa Gaziantep Osmaniye Kızıltepe Nusaybin Nizip Ko M 4 Aleppo Kirkuk کرکوك Deir ez-Zur Hama حماة Syria Homs M20 3 Lebanon Baqubah بعقوبة O 2 Ramadi الرمادي

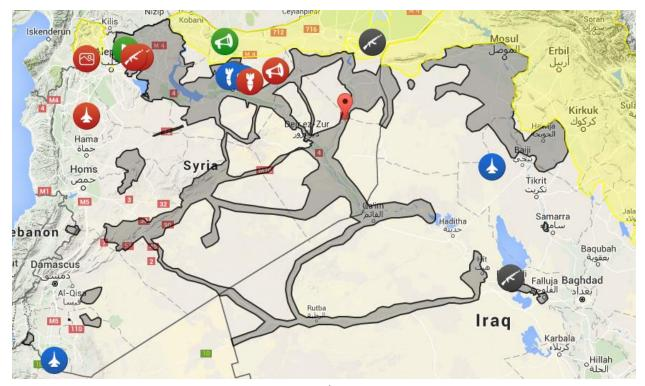
1 January 2015

Iraq

Karbala



1 June 2015



19 November 2015

ISIS prediction for 2020:



http://www.mirror.co.uk/news/world-news/isis-unveils-chilling-new-map-6224227

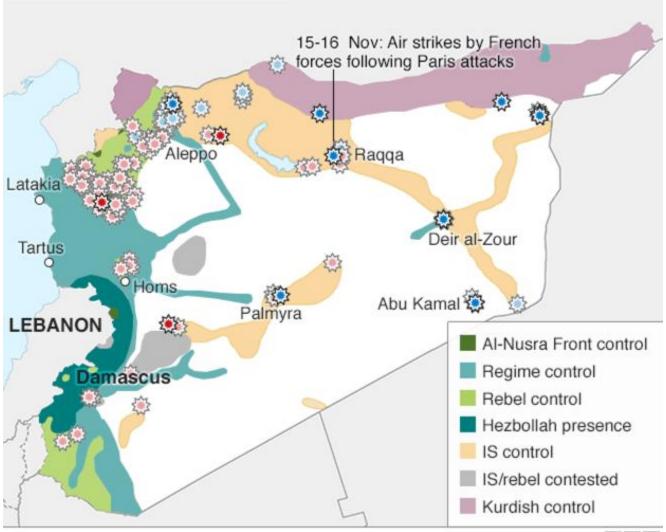
Russian and US-led strikes in Syria

US-led coalition air strikes

Russian air and cruise missile strikes

⊕ 9 – 16 Nov

♠ 9 – 15 Nov



Source: Institute for the Study of War, US military (excl French strikes 15-16 Nov) French Defence Ministry. Locations may have multiple strikes

http://www.bbc.com/news/world-middle-east-27838034

BBC